

# THE MALTINGS HADDENHAM

**Travel Information Pack** 





# CONTENTS

About this travel information pack	4
Local amenities	5
Walking & cycling	6
Public transport	8
Car sharing	13
Taxi	13
Electric vehicles	14
Other useful advice	15
Useful contacts	17
Accessibility plan	18
Local transport plan	19



## WELCOME TO THE MALTINGS

This Travel Information Pack contains useful information about your travel options in and around Haddenham.

Making the most of the sustainable travel options available has plenty of positive benefits for you including:

Improving your fitness, health and wellbeing Reducing your travel costs Reducing your travel times Improving your accessibility to local services Making the community safer Improving your travel choices Creating a cleaner, more vibrant community





## ABOUT THIS TRAVEL INFORMATION PACK

We are proud to introduce The Maltings Residential Travel Plan developed in conjunction with Cole Easdon Consultants.

This Travel Information Pack is designed to assist in making your move as easy as possible. It provides information on how to get around using public transport and other environmentally friendly methods to commute to work, visit friends and family or explore the area.

The Maltings is situated to the northeast of Haddenham and within walking distance of local shops, schools and is accessible to local bus services into the village centre, Thame, Aylesbury and Oxford. Haddenham & Thame Parkway railway station is within easy reach offering direct train services into High Wycombe, London Marylebone, Oxford, Banbury and Birmingham Moor Street.

A primary aim of the Residential Travel Plan, in line with government guidance, is to encourage the use of more sustainable forms of transport such as walking, cycling, public transport or car sharing. The headline objective of the Travel Plan is to reduce the proportion of trips made by single occupancy car, and to increase the proportion of trips made by walking, cycling and public transport to and from The Maltings; and we need your help to achieve this!

This guide provides further information regarding opportunities for sustainable transport in the area, for your daily trips as well as those journeys you undertake less frequently. Sustainable transport modes are those which have a low impact on the environment.

## Scan the QR codes provided throughout this pack to access online content.

Please take a few moments to read this Travel Information Pack and consider how its contents may assist you to make more sustainable travel choices.

## LOCAL AMENITIES

The Maltings is sustainably located within a comfortable walking or cycling distance to shops and local facilities. Please refer to the Accessibility Plan enclosed with this Travel Information Pack.

Approximate Travel Times to Key Local Facilities	Distance	By foot	By cycle
Haddenham Post Office & Convenience Store, Churchway	290m	3 minutes	1 minutes
Unite Gym, Broadmoor Farm, Stanbridge Road	400m	5 minutes	2 minutes
Broadmoor Farm Sports Bar & Venue, Stanbridge Road	450m	5 minutes	2 minutes
Focus Hairdressing, Bradmoor Farm, Stanbridge Road	500m	6 minutes	3 minutes
Townsend Coomunity Orchard	750m	9 minutes	4 minutes
Haddenham Community Infant School, Woodways	850m	10 minutes	4 minutes
Banks Park, Banks Road	900m	11 minutes	5 minutes
Haddenham Dental, Banks Cottage, Banks Road	900m	11 minutes	5 minutes
Haddenham Medical Centre & Pharmacy, Stanbridge Road	900m	11 minutes	5 minutes
Banks Parade, Banks Road	1.0km	12 minutes	5 minutes
The Powdered Wig Hair Salon, Dollicott	1.0km	12 minutes	5 minutes
Haddenham Community Junior School, Woodways	1.0km	12 minutes	5 minutes
Haddenham Centre, Woodways	1.0km	12 minutes	5 minutes
Rising Sun Public House, Thame Road	1.1km	13 minutes	6 minutes
Front End, Banks Road	1.1km	13 minutes	6 minutes
Turn End Botanical Garden, Townside	1.2km	14 minutes	6 minutes
Hampden Vets, Roberts Road	1.2km	14 minutes	6 minutes
Haddenham Garden Centre, Stanbridge Road	1.4km	17 minutes	7 minutes
Byron Lopez Style, The Croft	1.6km	19 minutes	8 minutes
Kings Head Public House, High Street	1.6km	19 minutes	8 minutes
Haddenham St Marys C OF e Primary School, Aston Road	1.9km	23 minutes	10 minutes
Little Italy Espresso Bar, Haddenham & Thame Parkway Station	2.0km	24 minutes	10 minutes

The Community Library and Village Hall, a pre-school, a gym and a park are all located at **Banks Park**.

**Banks Parade** features a hair salon, a fish & chip take-away, a coffee shop, a dry cleaner, a greengrocer, a branch of Morrisons Daily and an Amazon counter. **Front End** features a bakery, a barbers, an Indian take-away and a coffee shop.

**Tibbs Road** features a branch of the Coop, a nursery, a recreational area and the Haddenham Airfield Pavilion





## WALKING & CYCLING

#### BENEFITS OF WALKING AND CYCLING

One of the easiest and cheapest ways to travel is to walk, particularly if your destination is within 2 kilometres (1.2 miles) of your new home.

Walking is also a versatile mode of travel - there's no waiting around, no congestion and no cost.

If your destination lies within 5 kilometres (3.1 miles) of your new home, why not cycle? Cycling is fast, convenient and cost-effective. All of the facilities detailed on page 3 of this pack are located within a 20 minute cycle ride. As The Matings progresses, good quality, direct and well-lit footways throughout the development will be provided. These routes will connect to existing paths which provide access to the local area.

#### KEY BENEFITS OF WALKING AND CYCLING

 Improves wellbeing by relieving stress, improving fitness, building stamina and burning excess calories

 Helps prevent chronic and life threatening illnesses and gives you a healthier heart

- Maintaining a bike for a year costs twenty times less than maintaining and driving a car
- Reduces congestion and pollution on our roads.

#### WALK THE WYCHERT WAY

The Wychert Way is a circular walk located in a delightful part of the Vale of Aylesbury.

The route passes very close to Haddenham as well as linking the villages of Chearsley, Cuddington, Dinton, Ford, Aston Sandford and Kingsey and provides views of the Chiltern Hills.

The route can be accessed from Station Road, approximately 2.1km to the southwest of The Maltings.

Visit wychert.org.uk for further information.





GIBRALTAR

DINTON

### HADDENHAM

ASTON SANDFORD

KINGSEY





## **PUBLIC TRANSPORT**

#### PLAN YOUR WALKING ROUTES

#### **Useful websites**

**Buckinghamshire County Council** buckinghamshire.gov.uk/parkingroads-and-transport The Ramblers ramblers.org.uk Plotaroute plotaroute.com

# Useful apps

Go Jauntly MapmyWalk Pedometer OS Maps

#### PLAN YOUR CYCLING ROUTES

#### Useful apps **Useful websites** Buckinghamshire County Council buckinghamshire.gov.uk/parking-roads-MapmyRide and-transport Cycle Streets cyclestreets.net

Strava

#### NHS Active 10 Walking Tracker



CycleStreets Journey Planner



#### CYCLE PROTECTION & ADVICE

**Bike Register Scheme** Where you can register your bike to keep it protected. bikeregister.com

Cycling UK Provides details of local cycling projects cyclinguk.org

**ParkThatBike** If a business you cycle to doesn't have enough cycle parking. parkthatbike.info

Sustrans For handy guides on how to look after your bike. sustrans.org.uk

Haddenham Hillies Your nearest bicycle user group. www.haddenham.net/organisations/ clubs-interest-groups.html

#### CYCLE TRAINING

Haddenham Cycle Training is a local not-for-profit organisation which teaches cycling through the National Bikeability scheme.

They teach 1 to 1 or in groups, with sessions available for adults and children. Training is available from beginner level right up to giving a cyclist confidence to cycle through busy town centres.

For further information email fiona@haddenhamcycletraining.org.uk



Scan the QR code to access the web links on this page



#### BENEFITS OF PUBLIC TRANSPORT

Travelling by bus or train can be quicker, cheaper and more convenient than using your car and provides a significant environmental benefit.

Using public transport can remove the stress of finding a car parking space, sitting in traffic and the costs of owning a car. Furthermore, you can travel to your destination while you relax with a newspaper, listen to some music or catch up on social-media.

#### **BUS INFORMATION**

**Traveline** traveline.info

Buckinghamshire County Council buckinghamshire.gov.uk/parking-roads-andtransport

Redline Buses redlinebuses.com

Red Rose Travel redrosetravel.com

**Z & S Transport** zandstransport.co.uk

#### RAIL INFORMATION

National Rail nationalrail.co.uk Chiltern Railways chilternrailways.co.uk

Please also refer to the Accessibility Plan enclosed with this Travel Information Pack for the location of local bus stops and routes. Timetables for bus and train services change all the time, so see the web links provided in the Contact Information Table at the end of this pack.



Scan the QR code to access the websites above



#### SUMMARY OF REGULAR BUS SERVICES OPERATING FROM THE MALTINGS

Your nearest bus stops can be found at the junction of Churchway and Stanbridge Lane approximately 290m to the south of the entrance into the development. These stops are referred to as Rudd's Lane. Bus service X20 serves the Rudd's Lane bus stops and provides a frequent and direct service to Aylesbury, Haddenham & Thame Parkway station, Thame and Oxford city centre.

Additional bus services can be accessed from Banks Road, approximately 1.1km to the southwest of the development.

Service	Stop location	Route summary	Approximate frequency
111 Z&S Transport	Banks Road	Oakley - Brill - Chilton and Essington (a) - Long Crendon - THAME Town Centre - Haddenham & Thame Parkway Station - HADDENHAM - Ford Village - AYLESBURY Town Centre	Monday & Friday Daytime: 2 return journeys
112 Z&S Transport	Banks Road	Waddesdon - Upper Winchendon - Ashendon - Brill - Oakley - Long Crendon - THAME Town Centre - Haddenham & Thame Parkway Station - HADDENHAM - Ford - Bishopstone - Stoke Mandeville - AYLESBURY Town Centre	Wednesday & Friday Daytime: 1 return journey
121 Red Rose Travel	Banks Road	THAME Town Centre - South Thame - East Thame - North Thame - Haddenham & Thame Parkway Station - HADDENHAM - Church End - The Grove	Weekdays & Saturday Daytime: 1 bus per hour
KEY: (a) Chilton and Es	ssington are only s	erved on Mondays.	

#### CONCESSIONARY TRAVEL

Older residents, or those with specific disabilities, may be able to take advantage of free off-peak travel on local buses throughout Buckinghamshire and the rest of England. For a guide to concessionary travel, visit <u>concessioncard.net</u>



## X20 Operated by Redline Buses

#### Buses up to every 15 minutes Monday to Friday daytime

AYLESBURY Town Centre STONE THE MALTINGS HADDENHAM HADDENHAM & THAME Parkway Station THAME Town Centre THORNHILL Park & Ride HEADINGTON BROOKES UNIVERSITY OXFORD City Centre

AN EXCELORED				
To Aylesbury Monday to Friday		To Oxford Monday to Friday		
06:25-07:45	every 40 minutes	05:10-07:00	every 20 to 30 minutes	
07:45-09:45	every 20 to 30 minutes	07:00-14:55	every 15 minutes	
09:45-16:45	every 15 minutes	14:55-18:55	every 20 minutes	
16:45-20:45	every 20 minutes	18:55-21:55	every 60 minutes	
20:45-23:45	every 60 minutes			
Saturday		Saturday		
06:30-20:45	approximately every 30 minutes	05:30-18:55	approximately every 30 minutes	
20:45-23:45	every 60 minutes	18:55-21:55	every 60 minutes	
Sundays & Public Holidays		Sundays & Public Holidays		
08:40-18:40	every 30 minutes	06:45-16:45	every 30 minutes	
18:40-23:40	every 60 minutes	16:45-21:45	every 60 minutes	



#### BUY YOUR BUS TICKET ON YOUR MOBILE

The mytrip app allows you to buy bus tickets, check where your bus is and when it is due to arrive at your bus stop. You can also use the app to plan your journey in advance or see how busy the bus is!

Travel all day on service X20 into Oxford and Aylesbury and as far as High Wycombe, Milton Keynes, Tring, Dunstable and Bicester with the Red Group Zone ticket for just £8.00 a day. These are valid on any bus services operated by Redline Buses, Red Rose Travel and Red Eagle Buses.



#### THERE ARE A NUMBER OF WAYS TO SAVE MONEY ON BUS TRAVEL

#### Buy a longer period ticket.

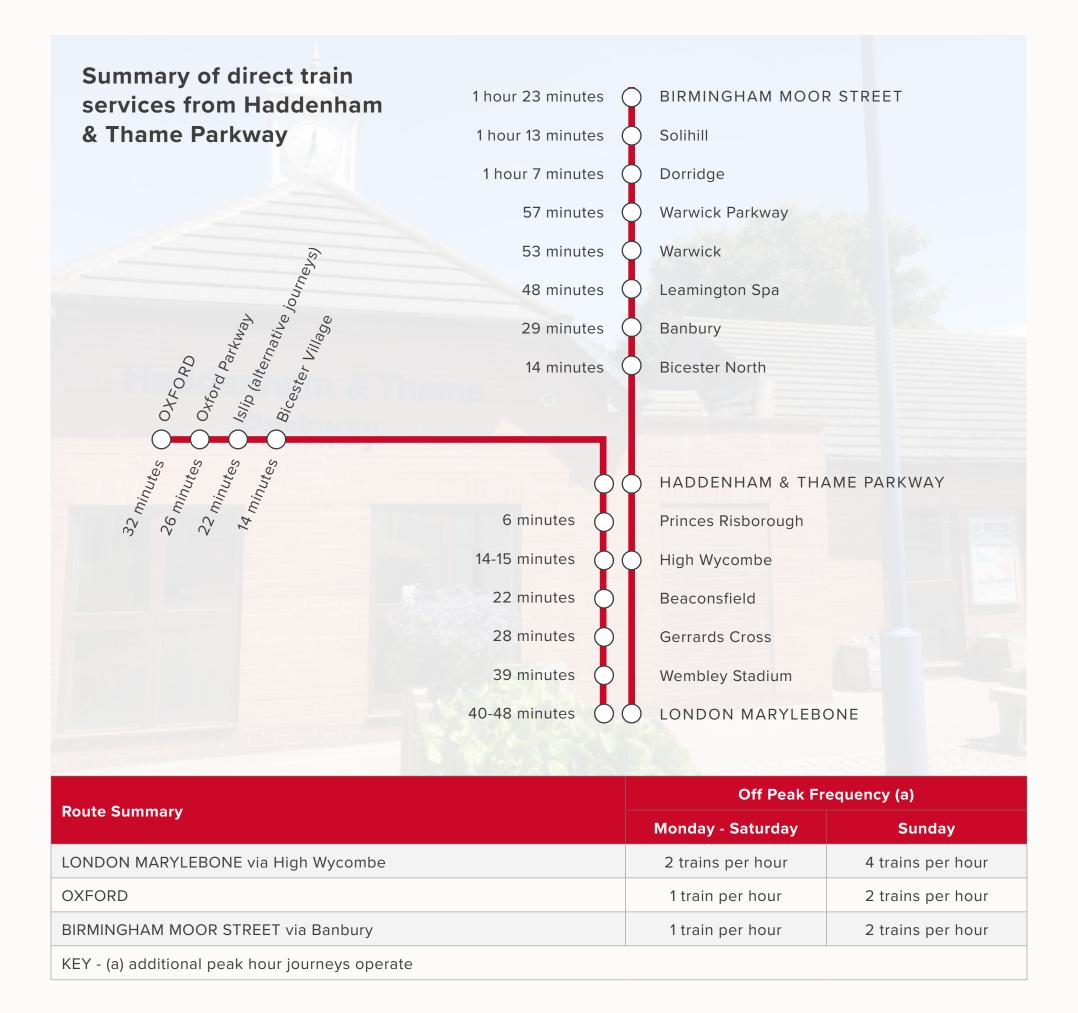
A 28-day ticket costs only £3.92 a day, which is a saving of more than 20% (based on 20 days travel). Travel every day within this period and the savings increase to more than 50%. 28 day ticket £110.00

Savings of at least 25% can be made by purchasing a weekly ticket. Weekly ticket £30.00

#### **Travel in a Group**

Two adults and three children (under 16) can travel for £18.00 per day

Further information can be found on the mytrip app or Redline Travel website.



Buy tickets on your mobile phone by downloading the Chiltern Railways app. Visit railcard.co.uk for further information.



#### TRAIN SERVICES

Haddenham & Thame Parkway Station is the nearest railway station to The Maltings.

It is located approximately 2km to the southwest of the development and can be reached in approximately 24 minutes on foot and 10 minutes by bicycle. Alternatively, bus service X20 stops outside the railway station.

Train services provided by Chiltern Railways operate from London Marylebone in the southeast to Oxford and Birmingham Moor Street in the northwest.

Bicycles can be taken on board most trains serving Haddenham & Thame Parkway except those that arrive at their terminal between 07:45 and 10:00 or depart from their terminal between 16:30 and 19:30 on weekdays. If you plan to travel by bicycle to the station at those times, why not make use of the bicycle parking provided at the station.

#### TRAVEL FREQUENTLY BY TRAIN?

A network railcard could save you 1/3 off rail fares in the south east for £30 a year.

It is valid on all train services that operate through Haddenham & Thame Parkway as far as Oxford and Banbury. There are a range of railcards for families, pairs, students and seniors offering savings of up to 30% off normal rail fares.

Visit railcard.co.uk for further information.



Scan the QR code to access the websites on this page

he Maltings Travel Information Pack

#### CAR SHARE

Travelling with other people by car is an easy way to cut your CO2 emissions and save money.

By splitting costs with your fellow passengers, you will save on fuel and parking fees.

If you are interested in:

- saving hundreds of pounds per year,
- cutting your carbon footprint,
- reducing your stress, and
- making your journeys more sociable...

...then you should consider sharing your journeys to and from work! Liftshare is an online car sharing database to help people find other people they can car share with. Registration is completely FREE - find a match and start sharing the costs of your car journeys today.

For more information, visit liftshare.com Another useful car share site is blablacar.com

Visit the Liftshare Savings Calculator to see how much you could potentially save before signing up at liftshare.com/ uk/savings-calculator

#### TAXI

Using a taxi avoids the need to use or own a car and can be shared with other residents wherever possible. Here are some details of just a few of the taxi companies that operate within Haddenham:

Company	Telephone	Website
CabCo	01844 299444	cabcotaxis-haddenham.co.uk
Haddenham Airport Taxis	01844 854854	haddenhamairporttaxis.net
A2B Cars	01844 208125	-

GL56 CAB

## **ELECTRIC VEHICLES**

Electric vehicles are increasingly popular, and this will increase as vehicle manufacturers reduce and cease production of diesel and petrol fuelled cars by 2030.

The main advantage of electric vehicles is that they produce no tailpipe emissions providing benefits to the local environment including cleaner air and reduced noise.

An electric vehicle can cost less than a third to operate than a conventional petrol or diesel engine vehicle and with fewer moving parts this reduces the costs on maintenance.

#### CHARGING YOUR VEHICLE AWAY FROM HOME

Need to know where your nearest charging point is when you leave your home? Visit zap-map.com or download the app.

There are at least 39,000 charging points located across the UK, at over 23,000 locations, and this number is growing all the time.

#### THINKING OF GOING ELECTRIC?

Visit edfenergy.com/electric-cars/buyers-guide (or type in electric buyers guide), for more information on the benefits, what cars have the best range and what cars offer the best value for money. There are also incentives available to switch to electric vehicles. On zap-map.com you can locate the charging point best suited to your car, and also based on the speed that it will charge your vehicle.

Public charging points include those that are located at Banks Park adjacent to Haddenham Community Library.


#### ON-SITE CHARGING POINTS

All plots will be fitted with one electric charging point, either on the driveway or within the garage.

Visit gov.uk/plug-in-car-van-grants for further information



Scan the QR code to access the above websites





## **OTHER USEFUL ADVICE**

#### HOME DELIVERIES

To save journeys by car, why not do your shopping online?

Home deliveries enable you to take fewer trips by car to collect shopping and help you save time and money whilst doing so!

ASDA, Sainsbury's, Tesco, Ocado, Morrisons, Iceland and Waitrose & Partners all provide a grocery delivery service to The Maltings, with just a small delivery charge.

Also speak to your GP about getting repeat prescriptions ordered and delivered online. A number of companies including Boots, Pharmacy 2U, Lloyds Pharmacy, Well and Hey Pharmacist offer online prescription ordering with free delivery as does the NHS app.

#### USEFUL WEBSITES

ASDA groceries.asda.com Iceland iceland.co.uk Morrisons groceries.morrisons.com Ocado ocado.com Sainsbury's sainsburys.co.uk Tesco tesco.com/groceries Waitrose & Partners waitrose.com

#### WORKNG FROM HOME

Working from home enables you to save fuel costs as well as the stress of commuting.

If you work from home just once a fortnight you are reducing your commute by 10%, which saves you both time and money.

Studies have shown that people who work from home generate lower carbon emissions, reduce air pollution, use less fuel, paper and plastic and have a better work life balance. You may even find you are more productive as you're not being interrupted.

Flexible working allows you to balance your work and home life commitments and leave you feeling great.

If your employer supports home working, why not discuss this with them?



Scan the QR code to access the websites on this page

#### PERSONALISED TRAVEL PLANNING

The aim of Personalised Travel Planning is to encourage people to think about their current travel habits and consider how they could make those trips in a more sustainable way.

As part of the Travel Plan, we are offering FREE Personalised Travel Planning to all residents. Please email themaltings@redrow.co.uk for further information.

#### BETTER HEALTH HEALTHIER FAMILIES

Visit the NHS's Better Health - Healthier Families campaign website (NHS.uk/ healthierfamilies) for handy tips on how to eat healthily and keep active.

Your daily travel routine can greatly improve your health if you walk or cycle to local destinations, or even if you take the bus from one bus stop further along the route than usual!

If you would like help and advice to plan your journeys so they're more environmentally friendly, then please contact the Travel Plan Coordinator for The Maltings. Our details are:

#### **Travel Plan Coordinator**

6 Waterside Way Northampton NN4 7XD

Telephone (01844) 220206 Email Lee or Karen at themaltings@redrow.co.uk.

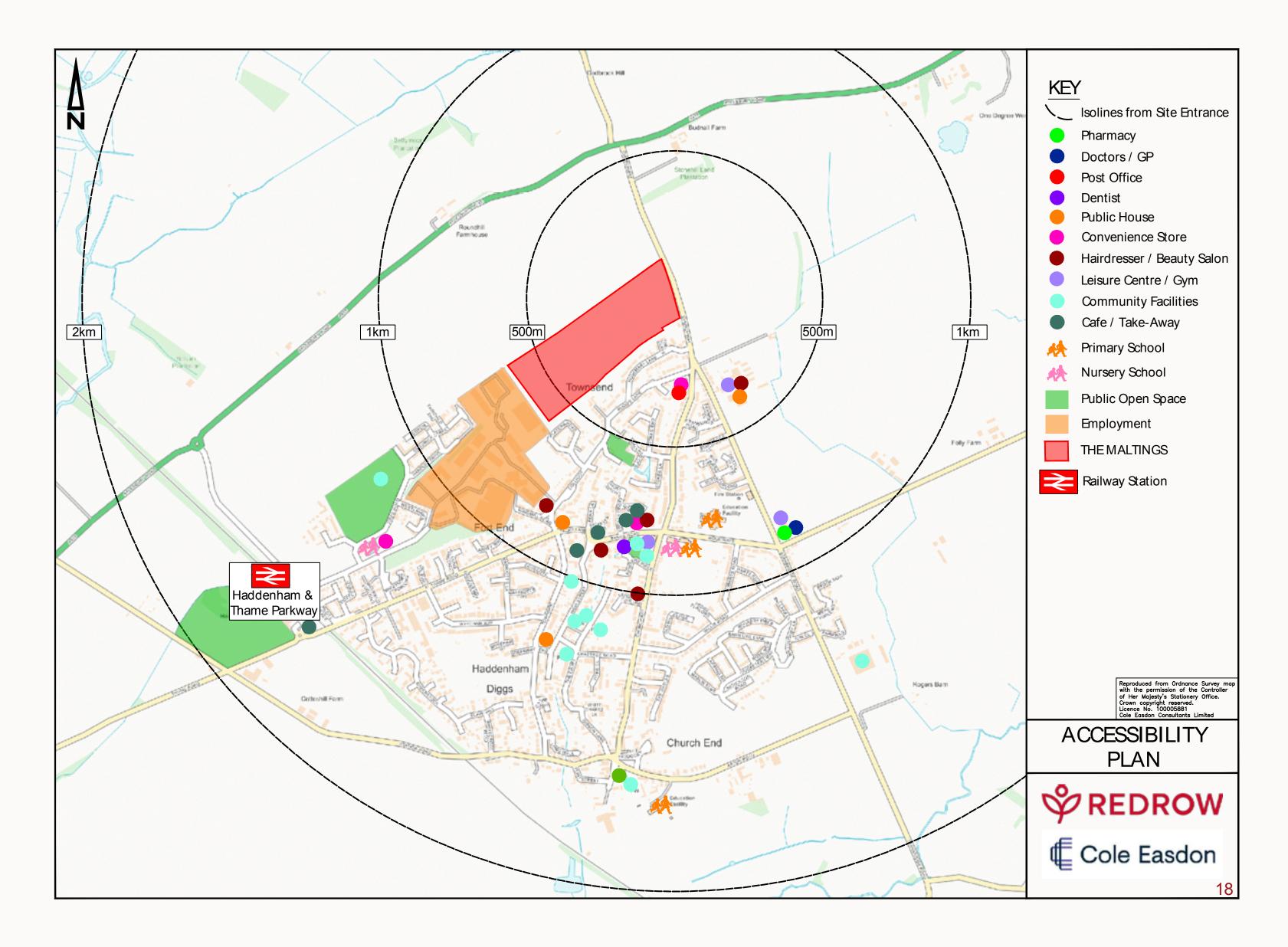


## **USEFUL CONTACTS**

Company or Authority	Service	Website	Telephone	Contact information/Twitter
Aylesbury & District Rambers Group	A local Ramblers group. Approximately 120 walks are arranged each year ranging from 4 to 16 miles.	aylesbury-ramblers.org.uk	_	Email pom.aylesburyramblers@gmail.com
Better Health - Healthier Families	A national campaign encouraging a healthy lifestyle.	nhs.uk/healthier-families	_	—
Bike Register Scheme	A national scheme where you can register your bike onto a police-approved database for free.	bikeregister.com	01689 660200	Email support@bikeregister.com
BlaBlaCar	A nationwide lift-sharing database to help people find other drivers or passengers to car share with.	blablacar.com	—	—
Buckinghamshire Council	Your county council. Use this website to ac-cess information including council tax, rubbish collections and transport information, as well as information on walking and cycling.	buckinghamshire.gov.uk	03001 316000	Use the general enquiries contact form Twitter <u>@BucksCouncil</u>
Chiltern Railways	Operator of all train services that serve Haddenham & Thame Parkway station.	chilternrailways.co.uk	02038 562007	Email Use the contact form on the website Twitter <u>@chilternrailway</u>
Cycle Streets	An online journey planner for cycling throughout the UK.	cyclestreets.net	—	_
Haddenham Hillies	Your local Bicycle User Group (BUG). The group meet at 6pm every Tuesday at the Kings Head between April and September offering a relaxed cycle ride where no one is left behind.	_	07966 138408	paul@campion.info_
Haddenham.Net	A website serving the village of Haddenham that provides useful information as well as news and events happening within Haddenham.	haddenham.net	_	_
Lift Share	An online car sharing database to help people find other people they can car share with.	liftshare.com/uk	_	—
The Maltings Travel Plan Co-ordinator	Contact for residents regarding the travel plan generally, sustainable travel options available to residents, travel plan promotions, marketing, travel surveys and travel plan monitoring.	_	01844 220206 ask for Lee or Karen	Email themaltings@redrow.co.uk
National Rail Enquiries	Rail transport information, journey planning, operators and timetables.	nationalrail.co.uk	03457 484950	Use the enquiry form on the website Twitter @nationalrailenq
Park That Bike	If the place that you're cycling to does not have any or enough cycle parking, you can request that this is addressed.	parkthatbike.info	01594 564344 or 07875 579549	Use the contact form on the website Twitter @ParkThatBike
The Ramblers	Provides various walking routes, which you can then select based on how easy or challenging you want the walk to be.	ramblers.org.uk	02039 613300	Email ramblers@ramblers.org.uk Twitter @RamblersGB
Railcard	The official UK retailer of Railcards by National Rail. Buy 16-25, 26-30, over 60, two-together, family & friends and network railcards offering 1/3 off rail travel.	railcard.co.uk	03453 000250	Email railcardhelp@national rail.co.uk Twitter @_Railcards
Redrow	The developer of The Maltings.	redrow.co.uk	01604 601115	Email sign into My Redrow Twitter @Redrow
Redline Buses	Operator of bus service X20 which serves Churchway (for The Maltings) to and from Aylesbury, Thame and Oxford.	redlinebuses.com	01296 426786	Email office@redlinebuses.com Twitter @RedlineBuses
Red Rose Travel	Operator of bus service 121 which serves Haddenham as well as other services within Buckinghamshire and South Oxfordshire.	redrosetravel.com	01296 747926	Email office@redrosetravel.com Twitter @red_rose_travel
Sustrans	Sustainable transport charity. Maps, information and advice on cycling throughout the UK can be found on the website.	sustrans.org.uk	01179 268893	Email supporters@sustrans.org.uk
Thame & Wheatley Ramblers Group	A local Ramblers group. A range of walks are organised as well as several social events and events further afield.	ramblers-oxon.org.uk/thame-wheatley	_	Use the enquiry form on the website
Traveline	UK public transport information, planning journeys, operators and timetables.	traveline.info	08712 002233	Use the enquiry form on the website
Wychert Way	For information about the Wychert Way.	wychert.org.uk	01844 290346	chasboon@aol.com

The information contained within this Travel Information Pack is correct at the time of publication

## ACCESSIBILITY PLAN



## LOCAL TRANSPORT PLAN

